Possible Scenario for the Vegetation Change in Seyhan River Basin and Role of Land Uses "Anthropozoic Pressures"

¹Atik, M., ²Tamai, S., ³Altan, T., ⁴Ando, M., ⁵Sano, J., ⁶Atmaca, M., ⁷Aktoklu, E., ⁶Kaplan, K., ⁸Artar, M., ⁶Güzelmansur, A., ³Çinçinoğlu, A., ⁷Büyükaşik, Y.

¹University of Akdeniz Faculty of Agriculture Department of Landscape Architecture, Antalya-Turkey

²Tottori University Arid Land Research Center, 1390 Hamasaka, Tottori-Japan

³University of Çukurova Faculty of Agriculture Department of Landscape Architecture, 01330 Adana-Turkey

⁴Kyoto University Field Research Center Kitashirakawa, Sakyo-ku, 606-8502 Kyoto-Japan

⁵Tottori University Agriculture Fac. Forest Ecology and Ecosystem Management Lab. 4-101

Koyama-MinamiTottori-Japan

⁶University of Mustafa Kemal Faculty of Agriculture Department of Landscape Architecture, Hatay-Turkey

⁷University of Mustafa Kemal Faculty of Science and Arts Department of Biology, Hatay-Turkey

⁸University of Karaelmas Bartın Forestry Faculty Department of Landscape Architecture, 74200 Bartın -Turkey

1. Introduction

Becoming a greater concern to scientific era, impacts of climate change have been studied thoroughly in different geographies (Reid et al, 2000, DeLuis et al, 2001, Vilalta, 2002). Mediterranean Basin presents the best example for the human impact on natural structure particularly natural vegetation (Atmaca et al, 2005). But recently climate change is another phenomenon that according to Tamai et al (2005) climate changes, especially precipitation and air temperature in semi-arid areas will likely effect the quality and the quantity of the vegetation.

In this joint work, potential impact of climate change on natural vegetation in Seyhan River Basin (Figure 1) within the framework of the Japanese-Turkish international research project 'Impact of Climate Change on Agricultural System in the Arid Areas' was discussed. Based on expected changes mainly on precipitation and temperature derived by Climate Group of the project, different scenarios on the potential impact of the climate change were indicated in terms of vertical distribution of the vegetation and more emphasis were put particularly on the role of land uses "anthropozoic pressures".

2. Different Scenarios on the Impact of the Climate Change on the Vegetation in Seyhan

Arid regions are expected to undergo

significant changes under a scenario of climate warming, but there is considerable variability and uncertainty in these estimates between different scenarios (Lioubimtseva, 2004). Relatively there are THREE main Scenarios that will be adapted by the Vegetation Group. *The first scenario* stands on the idea that such differences as 1.87 °C degree increase in temperature by 2070s would not cause substantial change on the vegetation. To have serious change on vegetation cover, vegetation distribution and plant productivity there is need at least 100-150 years of time. From that point, the 1st scenario formulated on the prediction "No Change o Vegetation" (Table 1).

Here still land use impacts need to be taken into consideration. Because human pressure will remain in the river basin, and so the athropozoic pressures.

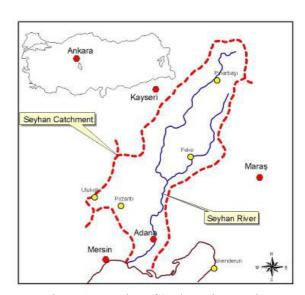


Figure 1. Location of Seyhan River Basin

The second scenario is precise that expected change in climate conditions 1.87 °C degree increase in temperature and −322.72 mm decrease in precipitation level will have impact particularly on the vertical distribution of the vegetation. Hereby altitude and distribution of different vegetation belts is the basic approach to overlap spatial temperature and precipitation data. According to altitude map nearly 70 % of the research area covers 1000 meters and higher elevations.

Having different study approaches both Turkish and Japanese Vegetation Groups worked on the vegetation on 1000 meters and above. Considering Second scenario we expect that rainfall change around 900-1000mm together with temperature would be effective on the vegetation on the lower basin area. Altitude and precipitation info showed us that rainfall change is happening around 900-1000 meters. Accordingly from sea level (0) to around 1000 meters there will not be concrete change on the vegetation belts but change on some typical species. However possible changes on the typical species and species combination that representing plant formations will be expected. A vertical distribution of present and expected future main vegetation types is given in Table 2. Main vegetation type will be Pinus brutia and macchia between 0-600 meters and Pinus brutia mixed forest between 600-1200 meters. Above Conifer forest mix with deciduous trees and after higher altitudes 1600 meters and above Conifer forest will remain (Table 2).

Apart from vertical distribution, according to more detail vegetation distribution (Table 3) we expect that some characteristic species will move from one elevation to another. With respect to the site aspects and direction, northern aspects are limiting factor of species diversity in the macchia vegetation where shade tolerant species form very thick cover and do not allow many others species survive. Nevertheless long-term changes need to be monitor in detailed level, covering all plant forms in the vegetation. Turkish Vegetation Group set up a constant monitoring parcels' system so far and further researches can easily be integrated about the change on vegetation. Plant analysis that will be carried out on these regular monitoring on these parcels in the future and the comparative studies with project results will supply more precise picture about the future vegetation. Hence constant monitoring parcels' system is an useful contribution, monitoring studies must carried out with certain intervals in the future.

The third scenario will cover both impact on the climate change and impact of anthropozoic pressures and relevantly, scenario for disturbed vegetation in 2070s (Table 1). There are already existing rural land use types of agriculture, stockfarming, forestry, mining, recreation, settlements which will remain in the future. But in terms of severe drought on the lower parts of the river basin would force further land use demands on the upper river basin areas and drastic change on both landscape and the vegetation by the possible conversion from crop fields to pastures or conversion from forest sites to agricultural field.

We expect that ant pressures will be more

Table 1. Three Scenarios adopted by Vegetation Group

1. Scenario	2. Scenario	3. Scenario		
The first scenario is that there will	The second scenario is that there	The third scenario is that there wil		
be no change on Climate	will be change On the Climate	be change On the Climate		
Conditions and relatively NO	Condition (1.87 °C degree increase	Condition (1.87 °C degree increase		
CHANGE on the Vegetation	in temperature and -322.72 mm	in temperature and -322.72 mm		
	decrease in precipitation level) and	decrease in precipitation level)		
	relatively CHANGE on the	TOGATHER with Human Impac		
	Vegetation	and relatively CHANGE on the		
		Vegetation		
As a result Potential Vegetation	As a result Potential Vegetation	1		
that present today will be the	that present today will be the	the Vegetation will be exaggerated		
Practical Vegetation in 2070s	Potential Vegetation in future by	by anthropozoic pressures and		
	2070s	change on Vegetation will be		
		further in 2070s		
	**In terms of Climate Conditions,	As a result Potential Vegetation		
	Change in <u>Temperature</u> and Change in <u>Precipitation</u> will be two main	that present today will be the		
	Disturbed Vegetation in 2070s			
	driving forces in Vegetation			
	Change by 2070s and onwards			

exaggerated by human settlements and agricultural land use demands on the lower part of the basin and rural land use and stockfarming on the upper part, particularly grazing around the timberline which would pull down the forest cover.

*Linear correlation between Plant Productivity and Temperature allows us to assess the Vegetation Change by the change in Average Temperature, which has already been expected to be increasing with 1.87 °C degree by the year 2070s. Here when the temperature increases so the photosynthesis increases and relatively the plant productivity.

**But relationship between Plant Productivity and Precipitation is rather complex. There is a linear correlation between Plant Productivity and Precipitation with around 400-600 mm, which turns out to be non-linear by 800-1000 mm of rainfall. And there is also a similar linear relationship between Vegetation Cover (%) and Precipitation in some degree of rainfall. Vegetation cover increases in parallel with the rainfall and stands still and does not change with non-linear correlation when the rainfall reaches up to some certain amount. More precisely;

- Average rainfall will be 650-322,72 = 327,28 mm in the lower basin which would create considerable change on the vegetation. It is vague whether macchia and Pinus brutia will survive under this circumstance but there will be clear change on the species within the plant formations. For example it is imprecise if such species as *Oleae europea var. oleaster, Daphne sericea, Laurus nobilis, Cercis siliquastrum, Phillyrea latifolia, Quercus coccifera, Stryrax officinalis* would maintain their woody forms under such amount of rainfall.
- Average rainfall will be 800-1000-322,72 = 477,28 677,28 mm in the upper basin. Under this circumstance its is unknown if submediterran deciduous species such *Fraxinus ornus*, *Ostrya* carpinifolia and deciduous oaks will survive
- Moreover one particular nature of Seyhan River Basin is the severe arid periods. Relatively number and the duration of the arid periods based on climate change for 2070 predicted by Climate Group of the project will be another factor on vegetation change. General expectation is that duration of the arid period will be longer with the sudden showery rains.

Plant growth and productivity are increasing when the amount of rainfall increases. But when the precipitation reaches at and above 1000 mm there will be no consequent change in either plant growth or productivity. Therefore draft estimation was

carried out for the lower parts of the Seyhan River Basin based on both the prediction of Climate Group, which has already been expected to be decreasing by – 322.72 mm. Considering that average amount of annual rainfall in the area is around 750 – 950 mm, such decrease by -322.72 mm will be a strong impact on the vegetation.

Vegetation Change on the Lower Seyhan River Basin

The Vegetation of Lower Seyhan River Basin is evaluated in different zones starting from sea level rising up to 800-1200 meters. Here we took account increasing temperatures and decreasing rainfalls. Lower Seyhan River basin is more characterized by Pinus brutia and macchia species. Between sea level and 100 meters Pinus halepensis, limited locations in Çamlık, Pinus brutia and macchia, where we can find sand dunes, marshland and reed beds in Cukurova Delta, on the lower basin, Because of intensive agricultural activities natural vegetation in this part of the basin almost disappeared. And remaining islets of natural vegetation is under heavy human impact. Up to 700 meters macchia cover either in primer or seconder form, has wider distribution mixed Pinus brutia (Table 2).

Above 700 meters submediterran species become apparent due to increasing amount of rainfall and decreasing temperatures. Here Pinus brutia is the dominant species with extensive distribution between 1200-1300m and forming close stands on the upper parts. Within humid valleys and particularly northern slopes typical submediterran species such Quercus infectoria ssp. boisseri, Q. Cerris, Q, pubescens deciduous trees with Ostrya carpinifolis, Fraxinus ornus and Carpinus orientalis are found. Then Pinus brutia leaves its place to macchia in some locations with Pistacia terebinthus. Arbutus andrachne, Fountanesia phillyroides, Styrax officinalis, Laurus nobilis, Cercis siliquastrum (Table 2). However general vegetation distribution along this altitude is not expected to change much but the species composition will change moving either to higher elevation or disappearing.


3. Role of Land Uses "Anthropozoic Pressures"

Vegetation in the eastern Mediterranean severely disturbed by anthropozoic pressure and it is very hard to estimate vegetation in the past (Tamai et al, 2005). But learning from the past, land use pattern will keep its critical role in terms of change of the vegetation.

Table 2. Present and expected future main vegetation types with characteristic species in eastern Mediterranean

-	Main Vegetation Expected Future Vegetation TYPE Characteristic Species	Pinus halepensis Pinus halepensis, (limited) Pinus brutia, Quercus P. brutia + coccifera, Calycotome villosa, Paliurus Machia spina-cristi, Olea europea var. oleaster, Phillyrea latifolia, Myrtus communis, Cistus creticus	Pinus brutia and macchia species; Quercus Pinus brutia coccifera, Olea europea var. oleaster, Pistacia forest + lentiscus, Pistacia terebinhus, Phillyrea latifolia, Ceratonia siliqua, Rhamnus alaternus, Calicotome villosa, Myrtus communis	Pinus Punus brutia; Quercus coccifera, Quercus infectoria Pinus brutia ssp. boisseri, Pistacia terebinhus, Phillyrea forest + latifolia, Myrtus communis, Ostrya carpinifolia, Cotinus coggyria, Daphne gnidium	Pinus brutia, Quercus infectoria ssp. boisseri, Pinus brutia Quercus cerris, Pistacia terebinthus, Myrtus mixed forest + comunis, Phillyrea latifolia Arbatus andrachne, Macchia Fontanesia phillyrioides, Ostrya carpinifolia, Styrax officinalis	Pinus brutia Pinus brutia, Juniperus oxycedrus, Ostrya mixed forest + carpinifolia, Quercus cerris, Quercus infectoria ssp. Macchia boisseri	Conifer forest Mixed Bibani, Abies cilicica, Juniperus oxycedrus, deciduous Trees Juniperus exelsa, Juniperus durupacea; Ostrya carpinifolia, Quercus cerris, Quercus pubescens, Quercus infectoria ssp. boisseri (Likely escalation of timber line)	Conifer Forests
-	Main Vegetation Expected TYPE Change	Pinus halepensis, P. brutia forest + Macchia	+ Macchia + Macchia decepitation decepitation	Finus brutia professes, decisuos min species + Macchia 222.72	Finus brutia mixed *- forest + + + ease	Pinus brutia mixed increforest	Conifer forest Mixed deciduous Trees *1.87 °C tempe	Conifer Forests
-	Present Vegetation Characteristic species	Pinus halepensis (limited location in Çamlık) Pinus brutia, F Quercus coccifera, Olea europea, Pistacia lentiscus, F Phillyrea media, Myrtus communis, Cistus creticus and nother macchia species	Pinus brutia mixed Macchia species; Quercus coccifera, F Olea europea, Pistacia lentiscus, Pistacia terebinhus, Laurus nobilis, Phillyrea latifolia, Daphne sericea, Myrtus communis Ceratonia siliqua, Cercis siliquastrum	Pinus brutia, Quercus coccifera, Quercus infectoria ssp. <i>I</i> boisseri, Pistacia terebinhus, Laurus nobilis, Arbutus fandrachne, Fontanesia phillyrioides, Ostrya carpinifolia, styrax officinalis, Cotinus coggyria, Daphne gnidium, Cercis siliquastrum	Pinus brutia, Pinus nigra, Juniperus oxycedrus, Quercus finfectoria ssp. boisseri, Quercus cerris, Quercus pubescens, Pistacia terebinhus, Arbatus andrachne, Fontanesia phillyrioides, Ostrya carpinifolia, Styrax officinalis, Carpinus orientalis, Laurus nobilis, cercis siliquastrum	perus	Pinus brutia, Pinus nigra ssp. pallasiana, Cedrus libani, Abies cilicica, Juniperus oxycedrus, Juniperus exelsa, Juniperus durupacea. + Decidous trees; Ostrya carpinifolia, Carpinus orientalis, Quercus cerris, Quercus pubescens	
	Elevation (meter)	0-100	100 – 400	400 – 700	700 – 900	900 – 1200	1200 – 1600 – + + + + + + + + + + + + + + + + + +	

Occupation of the Area: Occupation of the area traces back as earlier as to neolitic periods and Hittites in 1000s BC and the use of natural forest as earlier as antic times to Phoenician, Egyptians, and Romans. They used *Pinus nigra* forest to build ships. The forest itself was very dense and productive one and known with its high quality. After Hittites, Romans and Byzantines, Turks came from Asia and settled in Anatolia around 12th Century (Ener, 1990). Around 1930s there were 7 villages in and around Aladağ (Yalgın, 1950). Today there are 26 villages with direct impacts on forests, nomadic and semi-nomadic lifestyle has been continuing on the upper basin Agriculture: Most of the agricultural fields in the area stand on the slope lands. They are usually stony and have boulder surfaces and poor. Availability of the flat field for agriculture is quite limited which is likely lead to surface erosion (Picture 1). Using fallow fields for grazing, meeting the need for animal forage and also preventing surface erosion, forage cultivation is supported by the government. Relatively the size of the cultivation area was extended. Yards and gardening practices are more based on Cherry production which is an important income for farmers. Impact of agriculture on the natural environment becomes more apparent that dense agricultural practices on the slopes damage the soil surfaces.



Picture 1. Agricultural land use patterns in Posyağbasan Village (Deneri, 2006)

Stock farming: Stock farming is carried out in the area in two terms; nomadic way of stock farming and sedentary stockfarming. Nomadic way has been the oldest traditional type that people take their animals to Taurus Mountains for grazing for at least one season starting from very early spring to late autumn. Moving from one location to another nomadic life style shapes the land use patterns (Picture 2). In terms of environmental effects goat herding is the major concern in stock farming nearly

in 65 %.

Although the decrease on nomadic stock farming comparing to past, local people still take their animals to the plateaus for grazing between May to September. In sedentary way, locals stay in the villages and use forest around the village for grazing. Which are subjected to high grazing pressure with the degradation on natural vegetation. During the winter time with heavy snowfall when the villagers are not able to take their animals to grazing, they cut the young branches of old trees providing food for stocks (Picture 3). Consequently typical forms of particularly fir (*Abies cilicica*) and cedar (*Cedrus libani*) and juniper (*Juniperus oxycedrus, J., exelsa*) disappear, productivity and vitality of trees decreases.



Picture 2. Way and the impact of grazing in the area (Deneri, 2006)



Picture 3. Tree cutting for stockfarming (Deneri, 2006)

Forestry: Natural forest in the area called "Pos", which comes from the local identification of black pine (*Pinus nigra*). Old documents indicate that the area was covered by dense vegetation of Red pine (*Pinus brutia*), Black pine (*Pinus nigra*), Juniper (*Juniperus oxycedrus, J. exelsa*) and Oaks (Yalgın, 1950). According the forest classification, timber productivity and quality is valued rather than

diversity, and 23 % of the forest described as distorted forest. Tree plantation, forest regeneration and seedling is carried our by forestry service. But afforestation works have been rather based on certain species; Pinus brutia in lower areas and Pinus brutia, Pinus nigra and Cedrus libani in upper parts of the Seyhan River Basin which is rather monoculture and would restrain the species diversity in the vegetation.

Mining: Mining activity has a long history in the area. There are very old mine spots where people took the material out and basically used the natural forest and timber to work on mines for useful production. The wood from the natural forest was the basic source to produce items from the mines (Picture 4). Mining activity is based on chrome, plumbic (lead) and iron (Akyel, 2004). Authority of the mines belongs to Forestry Service as all mines are in forest sites, which can provide control and limits environmental impacts.



Picture 4. Impact of mining in the area

4. Discussions

Climate is the main farce on the distribution of vegetation. DelBarrio et al, (2006) indicated two general conclusions that despite the uncertainties; climate change involves the development of transient conditions and fragmentation within the core of species distributions. According to the scenarios on the vegetation change adapted by ICCAP Vegetation Groups main vegetation types along altitude is not expected to be changed by 1.87 °C temperature increase and -322.72 mm precipitation decrease. But some characteristic species (core species) would move into higher elevations or would not appear.

- *Pinus brutia* forest on the lower part of Seyhan River Basin will survive. However there will be potential risk for the existence of *Pinus brutia* forest in case of unfavourable environmental condition such as thin layer of soil, poor water holding capacity and sloppy-rocky south aspects
- macchia vegetation generally will remain and will move higher elevation by temperature increase and rainfall decrease. Species composition of

macchia is expected to change towards humid tolerant species.

In this joint work, Japanese and Turkish vegetation groups developed there main scenario about the vegetation change based on the potential impact of climate change the 2070s and onwards. According to the first scenario there will not be a substantial change on the climate and so the vegetation (Figure 2).

According to the second scenario that expected change in climate conditions will be 1.87 °C degree increase in temperature and –322.72 mm decrease in precipitation level so we don not expect a substantial change on vertical distribution of the vegetation, but upwards movement in some vegetation belts such *Pinus brutia* mix forest, Conifer forest mixed deciduous trees as well as conifer forest by changing so characteristic species (Figure 3).

Apart from climate based environmental conditions there will be continuing human land uses and anthropozoic pressure on the vegetation, which need to be taken into account along with the climate change. Altan (2000) informed that forest degradation in Turkey basically stands on forest fires, grazing in the in the forest sites, land reclamations for agricultural lands and over use of forest resources. An exemplifying process on degradation levels of Mediterranean Vegetation is given in Figure 4.

The third scenario of the vegetation group is the potential impact of the climate change and impact of anthropozoic pressures (human use) on the natural vegetation. We expect that existing rural land use types of agriculture, stockfarming, forestry, mining, recreation, settlement developments will remain in the future. Güney et al (2006) suggested that bush and scrublands are densely used in the mountainous areas with the rising numbers of stocks. In terms of severe aridity, it would be possible to see such land conversion from forests to agricultural fields or pastures in the basin.

According to third scenario, we expect some changes with the main vegetation zones. For example timber line zone can be reduced by the nomadic land use in the plateaus, more by grazing on the upper parts and by the change in air temperature on the lower parts. In some cases second house developments and recreation would be another driving force on the declining timber line (Figure 5).

Whatever the change on the vegetation will be

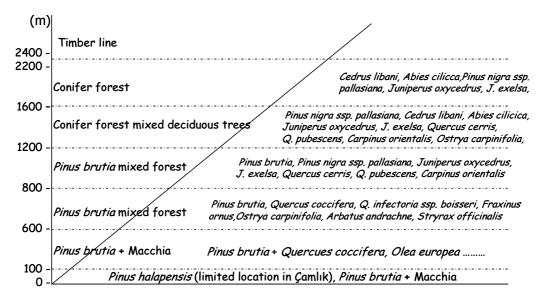


Figure 2. Expected change on vertical distribution of vegetation according to first scenario

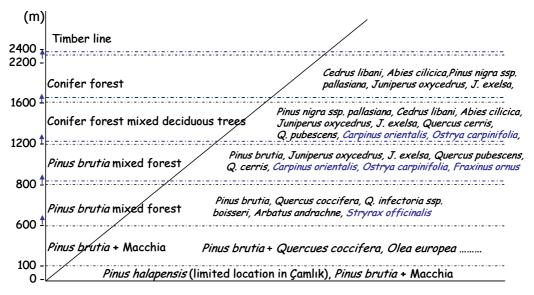


Figure 3. Expected change on vertical distribution of vegetation according to second scenario

in the future based on either climate change on land use demands, long-term monitoring on site will be needed for the exact change that the area will experience. Such changes can be monitor in used and un-used areas to see the impact of climate of its own and, impacts of anthropogenic pressures on the vegetation. Constant monitoring Parcels' System set up by Turkish vegetation group in Seyhan River Base can be used for farther studies. Plant analysis that will be carried out on these regular monitoring on these parcels in the future will provide precise information about the vegetation change by 2070s and onwards.

5. Literatures

Akyel, R., 2004. Tüm Yönleriyle Aladağ.

Yayınlanmamış Kitap, Adana.

Altan, T., 2000. Doğal Bitki Örtüsü. Ç.Ü. Ziraat Fak. Genel Yayın No: 235. Ders Kitapları No: A – 28. Adana

Atmaca, M., Altan, T., Aktoklu, E., Kaplan, K., Atik, M., Artar, M., 2005. Constant Monitoring Parcels'System that Set Up in Seyhan River Basin and Vegetation Analyses. The Progress Report of ICCAP, Pages 25-35.

Deneri, V., 2006. Aladağ İlçesi Pos Orman İşletmesi Alanında İnsan Orman İlişkilerinin Araştırılması. Çukurova Üniversitesi Fen Bilimleri Enstitüsü Peyzaj Mimarlığı Anabilim Dalı, Adana.

DeLuis, M., Garcisca-Cano, M.F., Cortina, J., Raventos, J., Gonzales-Hidalgo, Sanchez, J.R., 2001. Climatic trends, disturbances and

NATURAL FOREST (Human Uses; clear cutting, forest fires, over grazing, land reclamations) MACCHIA Primer Seconder DEGRADATION MACCHIA Garique Frigana Pastures Agricultural Fields Steppe Steppe

Figure 4. Degradation Levels of Mediterranean Vegetation (Altan, 2000)

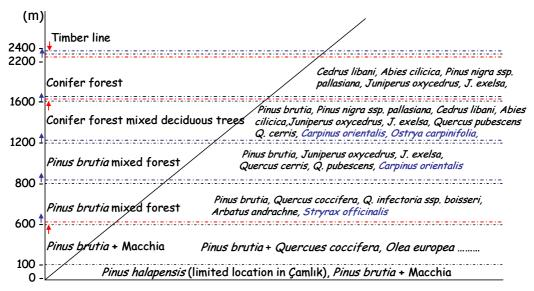


Figure 5. Expected change on vertical distribution of vegetation according to third scenario

short-term vegetation dynamics an a Mediterranean Schrubland. Forest Ecology and Management No 147, Pages 25-37.

Ener, K., 1990. Tarih Boyunca Adana Ovasına Bir Bakış, Hürsöz Gazetecilik, Yayıncılık Ve Matbaacılık, Adana.

Güney, O., Gül, A., Darcan, N., Çeliktaş, N., Güney, İ., Işık, H., 2006. Results of Agricultural System Involving Livestock Production in Lower Part of Seyhan River Basin (within ICCAP). Final Report.

Lioubimtseva, E., 2004. Climate change in arid environments: revisiting the past to understand the future. Progress in Physical Geography 28,4 (2004) pp. 502–530.

Reid, R.S., Kruska, R.L., Muthui, N., Taye, A.,Wotton, S., Wilson, C.J., Mulatu, W., 2000.Land-use and land-cover change dynmamics in response to changes in climatic, biological and

socio-political forces: the case of southwestern Ethiopia. Landscape Ecology, 15 Pages 339-355.

Tamai, S., Ando, M., Sano, J., 2005. Stand Structure and Characteristics of Tree Growth in Plant Communities of the Eastern Mediterranean Region of Turkey. The Progress Report of ICCAP, Pages 73-75.

Vilalta, J.M., Pinol J. Beven, K., 2002. A hydraulic model to predict drought-induced mortality in woody plants: an application to climate change in the Mediterranean. Ecological Modelling No 155, Pages 127–147.

Yalgın, A.R., 1950. Toroslar'da Karatepeli Bölgesi, Yurt ve Etnoğrafya. Ulus Basım Evi, Adana.